# **OREGON LAKES AND RESERVOIRS**

# LAKE COUNTY

# MASTER PLAN FOR ANGLER ACCESS AND ASSOCIATED RECREATIONAL USES



Oregon State Game Commission
Lands Division



# LAKE COUNTY LAKES AND RESERVOIRS

Master Plan for Angler Access

and

Associated Recreational Uses

bу

Oregon State Game Commission

Lands Section

September 1973

# TABLE OF CONTENTS

סופו פו A	V T CITA'		Toloo	C	na da na	0000 60. 1	m 49										
LAKE	COUR	YTY	AREA	MAP		0	0	٥	•	6	ø	ø	0	٥	٥	ø	5
AICI	YTIN	MAI	•	ø	0	ø	ø	0	<b>o</b> ,	ø	, <b>•</b>	6	. 6	0	6	ø	L
THE	PLAN		• •	٥	9	0	. 0	0	ø	•	0	0	ø	ø	٥	0	1

#### OREGON LAKES AND RESERVOIRS

Lake County

Master Plan for Angler Access

and

Associated Recreational Uses

This report details a plan that we hope can be followed to solve access problems and provide additional recreational waters in Lake County. Too, we hope that all agencies that are interested in retaining existing water access as well as providing additional facilities, whether they be municipal, county, or state will all join in a cooperative effort to carry out this plan in an orderly manner. It is probable that Land and Water Conservation Funds will be available on a 50-50 matching basis. In order to acquire these funds, it will be necessary to apply through the Oregon State Highway Department.

Lake County occupies 8,340 square miles in south central Oregon and supports a rather static population of about 6,740 people. The major economy of the area is derived from lumber, agriculture, livestock, mining and recreation.

The lakes and reservoirs of Lake County provide angling and waterfowl hunting opportunity not only to local residents but to a growing number of in-state and out-of-state visitors who come to enjoy the comparatively uncrowded, high altitude features of this southern Oregon county.

With a rather sparce precipitation pattern of about 16 inches annually, the county has a surprising number of lakes and man-made reservoirs in some areas.

The northern third of the county is nearly devoid of standing water, due largely to topography and precipitation patterns. One large pond is maintained at Christmas Valley in connection with a real estate enterprise but potential for recreational development of water in this part of the county is not readily apparent.

The southeast third of the county is also quite arid but does host a large fishless alkaline body of water in Abert Lake and a series of lakes and potholes in Warner Valley. The shallow lakes here support a warm-water fishery and recreational water-fowl hunting. Some opportunity exists for constructing new reservoirs for trout fishing and these sites are identified in the plan.

Southwestern Lake County is mountainous and supports a large pine forest administered by the United States Forest Service.

Water is evidently more abundant here as several natural lakes are in evidence and extensive effort has been expended by private interests to store water in reservoirs for irrigation use in the valley floors. While several of these reservoirs, provide good fishing opportunity, many of them are utilized down to very shallow levels and do not support fish life.

Throughout the county, Bureau of Land Management,

U. S. Forest Service, and private range roads of varying

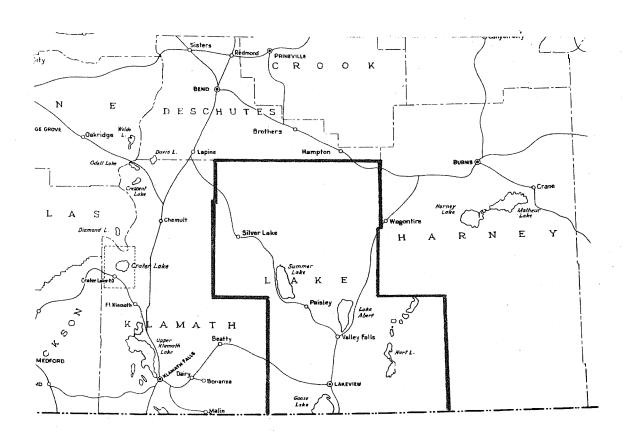
quality provide vehicle access to nearly all bodies of water.

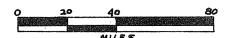
The improvements needed consist mainly of gaining access agreements for recreation on private pools, the creation of minimum pools for fish life, and the development of hard-surfaced ramps and sanitary facilities where heavy use is evident.

Eight sites in the county have been identified as having recreational reservoir potential. However, deepening or establishing minimum pools for fish in existing reservoirs has perhaps the greatest potential for increasing recreational opportunity for effort expended.

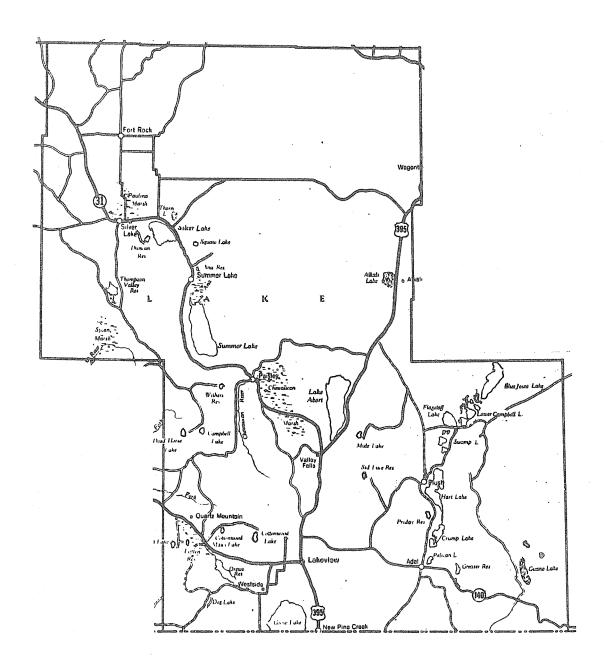
We realize in writing a plan of this type that we have not covered all of the potential impoundment sites available. What we have attempted to include are those existing and potential bodies of water that provide or could be developed to provide significant recreation at economically feasible costs. New sites or modification of existing sites that fit this criteria may be added to this report by supplement in the future.

# VICINITY MAP





Lake County is located in south central Oregon and borders both California and Nevada to the south. State Highway 31 connects Lakeview with points north, while Highway 140 from Klamath Falls transects the southern portion of the county.



# LAKE COUNTY AREA MAP

	Priority		C	<del>-</del>	<del></del>
Name Abert Lake	County		Lak	e	
Location 24 miles north of Lakev	riew				-
Township 34 S Range 21 E Sec.	Ownership Private	<u>&amp; &amp;</u>	BLM	la	nds
DESCRI	PTION				
Terrain Flat lake bed against s	harp fault rim.				Augusta 20
Cover type Sagebrush and grass		······································		NO DESCRIPTION OF THE PARTY OF	
Elevation 4,237' Surface acres 5,10	OO Water quality Alk	aliı	n		
Existing access Highway 395 and	dirt roads.				
ANGLER	NEEDS				
Find a fish that	will survive in wat	er.			
FISHE	RY				
No fishery due to alkalin ch					
NO II Shely due to alrain C.	laracter of water,				
	Recreation	**************************************		Complete vision	
Heavy Spring Summer Fall Winte		S	S	F.	W
Medium Light	Camping Fishing, boat				
Generation and descriptions of contracting the state of t	Fishing, shore				
(Ct - Cutthroat trout, GT - Golden trout, LT - Lake trou	Hiking t, Horseback riding	-	-		
BT - Brook trout, Rb - Rainbo			$\vdash$	-	
trout, Br - Brown trout, K -					
Kokanee, Ww - Warm water	Nature study				
game fish)	Picnicking			-	
	Sight-seeing Swimming	-			
	Water skiing			-	
REMARKS:	Waterfowl hunting			х	

Unsuccessful experimention with marine fish in past.

	Priority	A			
Name Albertson Reservoir	County	Lake			
Location 24 miles southwest of Lak	ceview				
Township 41 S Range 16 E Sec. 3	Ownership Private	& US	FS 1	ands	3
DESCRIPT	ION				
Terrain Rolling hills and moderat	e slopes			Mention of Street (1982)	
Cover type Pine forest					
Elevation 5,376° Surface acres 80+	Water qualityGood	d			
Existing access Improved USFS acces	s road near north	side	of r	<u>'ese</u> r	rvoir
ANGLER N	EEDS			٠	
Cooperative access agreement for	public angling on	priva	te 1	.ands	<b>3</b> e .
FISHERY	•				
Township 41 S Range 16 E Sec. 3 Ownership Private & USFS lands    DESCRIPTION					
	Spring Summer Fall Winter	Recreation			
	•	-		W	
		-			
WIFE STATE OF THE		Contract of the last		-	
(Ct - Cutthroat trout, GT -	-	Same and the same of the same			
			7.	-	
· · · · · · · · · · · · · · · · · · ·			_		
	•	tx tx	X		
·					
	<u>-</u>				
	Water skiing				

#### REMARKS:

Privately developed irritation pool. Backs up on some USFS land.

	Priority	<u>A</u>	Kanadiga and Salaman game and a	DOCUMENTO .
Name Ana Reservoir	County	Lal	кe	in the second second
Location 2 miles north of Summer 1	Lake community	en de la companya de		
Township 30 S Range 17 E Sec. 6	Ownership Privat	e lanc	ds	rational page
DESCRIPTI	ON			
Terrain Old lake bed				
Cover type Open range and farmland		Secure contrastitional sections	type (I) a three Board	
Elevation 4,220' Surface acres 62	Water qualityExce	llent		
Existing access Private road or	ff of State Highway	7		
ANGLER NE	HEDS			
Access agreement for public anglin sanitary facilities.	ng around bank. Ad	lditio	nal	
FISHERY				
Boat and bank fishery on rainbow	trout.			
Spring Summer Fall Winter	Recreation	hericated and acceptable and acceptable	Annual Control	
Heavy		SS	F	W,
Medium Light Rb Rb Rb	Camping			-
Light Rb Rb Rb Rb	Fishing, boat Fishing, shore	X X	X	X
(Ct - Cutthroat trout, GT -	Hiking		1	
Golden trout, LT - Lake trout,	Horseback riding			Description (Control of Control o
BT - Brook trout, Rb - Rainbow	Hunting, big game		x	
trout, Br - Brown trout, K -	Hunting, upland game		x	
Kokanee, Ww - Warm water *		хх	X	
game fish)	Picnicking			
	Sight-seeing			
	Swimming	х		
	Water skiing			
REMARKS:	Waterfowl hunting	1	X	
* Summer Lake District irrigation us	Waterions officer	us		
Large springs prevent ice cap on				

8

	Priority_	C		em
Name Big Rock Reservoir	County	Lake		Construction Construction
Location 12 miles north of Plush				alternatura de como de
Township 34 S Range 23 E Sec. 34 Ownership	BLM	land		
DESCRIPTION				
Terrain Moderate mountain slopes				
Cover type Sage brush and grass lands				
Elevation 5,260° Surface acres 6 Water qual	ity <u>Exc</u>	ellent		
Existing access Improved dirt BLM recreation	road			
ANGLER NEEDS				
Should have sanitary facilities in futu	ire.			
FISHERY				
Bank fishery for rainbow.				
ation 12 miles north of Plush  nship 34 S Range 23 E Sec. 34 Ownership BLM land  DESCRIPTION  rain Moderate mountain slopes  er type Sage brush and grass lands  vation 5,260° Surface acres 6 Water quality Excellent  sting access Improved dirt BLM recreation road  ANGLER NEEDS  Should have sanitary facilities in future.  FISHERY  Bank fishery for rainbow.  Spring Summer Fall Winter Recreation  vy Rb Camping S F W				
Spring Summer Fall Winter	creation			
		SS	F	W.
		X X	7	
(Ct - Cutthroat trout, GT - Hiking				
			x	e construction of the cons
trout, Br - Brown trout, K - Hunting, up	land game			
	y	x x	ж	
	E			
	g			

REMARKS:

Some drawdown for stock water.

				Priority	<u>A</u>		Della Service
Name Bi	g Swamp Reserv <b>⊙</b> i	r	er V	County	Lake	<u>}</u>	
Location	24 miles west	of Lakevie	W		October 1980 - March	e <del>(Tath (Sanasynopton</del>	
Township	38 S Range 16 E	Sec. 28	0wnership	Private	& US	FS	<u>lan</u> d
	*	DESCRIPT	ION				
Terrain _	Rolling hill	S ·		gant togstop continues they drop material and property a better	www.markenspecial		
Cover typ	e Pine forest				North Control of the	OMETOTO NATION	
Elevation	4,150' Surface a	cres 40	Water qual	ity Que	stion	abl	ę
Existing	access Unimpro	ved forest	roads.				
		ANGLER NI	EEDS	•			
Study o	f the water qual ummer kill exper	lity to det	ermine suit past.	tability	for f	'ish	•
		FISHERY					
Stunted	Spring Summer Fall Winter  Spring Summer Fall Winter  Recreation  Potential S S F W  Camping X X X X  Fishing, boat X X X  Fishing, shore X X X  Hiking X X X  Fishing, shore X X X  Fishing, shore X X X  Hiking X X X  Fishing, big game X X  Hunting, big game X  Trout, Br - Brown trout, K - Hunting, upland game X  Kokanee, Ww - Warm water game fish)  Sight-seeing  Swimming  Water skiing						
	e Big Swamp Reserveir  ation 24 miles west of Lakeview  nship 38 S Range 16 E Sec. 28 Ownership Private & USFS land  DESCRIPTION  Train Rolling hills  er type Pine forest  Vation 4,150' Surface acres 40 Water quality Questionable  sting access Unimproved forest roads.  ANGLER NEEDS  addy of the water quality to determine suitability for fish.  Were summer kill experienced in past.  FISHERY  Inted bullhead population only - no fishery at present.  Spring Summer Fall Winter  (Ct - Cutthroat trout, CT - Golden trout, LT - Lake trout, BT - Brook trout, R - Rainbow  trout, Br - Brown trout, K - Kokanee, W - Warm water game fish)  Secretion  Potential S S F W Camping X X X X Fishing, boat X X X Fishing, shore X X X X Horseback riding Hunting, big game Hunting, big game Hunting, upland game Nature study Picnicking Sight-seeing Swimming Water skiing Water skiing						
	Spring Summer Fa	all Winter	-	And the second s	•		
Heavy				<b>al</b>			<del>V</del>
Light				at.		-	
				9		-	
	(Ct - Cutthroat tro	out, GT -			ж	x	
			Horseback r	iding			
:						X	
						-	
		water		y		-	
	Some ITAM)		_	e !		+	
				6		-	
			~	gr i	-	<b>†</b>	
REMARKS.				<u> </u>		x	

This body of water stocked with both trout and warm water species without success. Stunted bullheads are in evidence.

Privately developed for irrigation, but not drawn down severely.

	Priority_	Cor	mplet	26
Name Blue Lake	County	Lak	9	
Location 13 miles northeast of Bly		·		<del>Partitions</del>
Township 35 S Range 16 E Sec. 17 Owner	ership <u>USFS</u> 1	and		
DESCRIPTION				
Terrain High mountain basin				***************
Cover type Coniferous forest				
Elevation 7,031 Surface acres 27 Water	r qualityExc	ellen	t	- Control
Existing access Two miles of moderate to	steep trail	from 1	Notti	ng Cr
ANGLER NEEDS			Camp.	·
Adequate as is.				
FISHERY				
Bank and pack boat fishery on rainbow	and Brook Tr	out		
Spring Summer Fall Winter	Recreation			3.000 (1000) (1000) (1000) (1000) (1000) (1000) (1000) (1000) (1000) (1000) (1000) (1000) (1000) (1000) (1000)
Heavy		S S	F	W
	ng, boat	x	<del>  x  </del>	
Fishir	ng, shore	ж	ж	
(Ct - Cutthroat trout, GT - Hiking	•	X X	Ж	
· · · · · · · · · · · · · · · · · · ·	back riding	X	X	
	ng, big game ng, upland game		-	
Kokanee, Ww - Warm water * Nature		X	h	
game fish) Picnic				
· · · · · · · · · · · · · · · · · · ·	-seeing			
Swimm	•			
	skiing			-
REMARKS: * Alpin	ne setting			

Located in the Gearhart  $\underline{\text{wild area}}$ . No developed facilities. Snowed in until around the last of June most years.

	1	Priority		В		
Name B	utcher Flat Reservoir	County	an ang and drope Story	Lal	ce	Determination of the second
Location	21 miles northwest of La	keview	at the suppression	Kalingan kan as		
Township	38 S Range 16 E Sec. 11	Ownership Privat	e 1	and	1	Recordered and the
	DESCRIPTI	ON				
Terrain	Rolling mountains	And the second s				
	ype Pine forest					
	on 5,540' Surface acres 150+	Water qualityGoo	d			
Existin	g access Unimproved forest	road and private ro	ads	3 .		
	ANGLER NE	EDS				
Coope	rative access agreement for	public access.				
	FISHERY					
Priv	ate land-fishery unknown.	Appears to have goo	d 1	fis	hery	7
pote	ntial.					
	Spring Summer Fall Winter	Recreation				
Heavy	SPILITE SUMMER TOLL WITHOUT	(Potential)	S	S	F	W
Medium		¥ •	X		Ж	
Light		Fishing, boat	X	X	X	
	(G) Contaborate Assert CO	Fishing, shore	×	X	X	-
	(Ct - Cutthroat trout, GT -	Hiking	X	Х	ж	
	Golden trout, LT - Lake trout, BT - Brook trout, Rb - Rainbow	Horseback riding Hunting, big game		ON THE PARTY NAMED IN	ж	-
	trout, Br - Brown trout, K -	Hunting, upland game	<del>                                     </del>			-
	Kokanee, Ww - Warm water	Nature study		*************		
	game fish)	Picnicking	ж	Ж	X	
	·	Sight-seeing	-			-
		Swimming			Ministrative et sens	-
		Water skiing			- Could receive	The state of the s

#### REMARKS:

Privately developed irrigation reservoir closed to public use. Heavy drawdown in summer.

	Prio	rity		В		
Name	Campbell Lake Coun	ty _	L	ake		
Locatio	n 22 miles southwest of Paisley			,	,	
Townshi	p 35S Range 17 E Sec. 6 Ownership U:	SFS	lan	d		
	DESCRIPTION					
Terrain	High gentle slopes	,				HERCENTROUTING
Cover t	ype Lodge pole pine					
Elevati	on 7,200 Surface acres 21 Water quality	E	XC@	lle	nt_	
Existin	g access USFS access roads - graveled.					
	ANGLER NEEDS					
Exist	ing dirt bank should be developed into har	rd s	urf	ace	d ra	amp.
	FISHERY					
Bank	and row boat fishery on stocked legal rain	nbow	tr	out	0	
	Spring Summer Fall Winter Recreat	ion				
Heavy Medium	Rb		S	S	Same of the last o	W-1
Light	Rb Camping Fishing, boat		-	$\frac{x}{x}$	X X	
	Fishing, shore		-	ж	ж	
	(Ct - Cutthroat trout, GT - Hiking			ж	X	
	Golden trout, LT - Lake trout, Horseback riding				ADDITION OF THE PERSON NAMED IN	
	BT - Brook trout, Rb - Rainbow Hunting, big gan			<u> </u>	X	ļ
	trout, Br - Brown trout, K - Hunting, upland Kokanee, Ww - Warm water Nature study	game	-	-	postennos con con	+
	Kokanee, Ww - Warm water Nature study game fish) Picnicking		-	K	ж	<del>  </del>
	Sight-seeing			-		1
	Swimming			ж		1
	Water skiing					

#### REMARKS:

Snowed in from November through June most years. No motor boat regulation in effect.

				4			Priority_	Con	ple	ete	Market Company
Name C	hrist	nas Va	lley	Pond			County	La	ke		Character reproducts
Location	21	miles	nor	theast	of S	ilver Lake		bes designations	Titulo (populario)	Webselsen	stanosko statuena
Township	27 S	Range	17 I	Sec.	. 10	0wnership	Privat	∈ c	orr	ora	tion
				DH	ESCRIPT	ION					
Terrain .	Flat	Lake	bed						-	Carlo acesano	MENOR CONTROL OF
Cover ty	pe <u>Or</u>	en ra	nge -	- sage	and	grass					<del>rinana (Capo</del>
Elevation	n <u>4,00</u>	0 ' <u>+</u> Su	rface	acres	30±	Water qual	ity Go	od	asia nen		
Existing	access	Pa	ved o	ounty	road	s off State	Highway				KOOPEDATOON
				Al	IGLER N	EEDS					
			Ade	equa te	priv	ate fishery	<b>"</b> •				
				<u> </u>	FISHERY						
Pri	vate s	and pu	blic	fee f	isher	y on rainbo	w trout.	i policie, bec			
Server 200 of the Oracle Server Serve				eta in menten andre en			and and the second and analysis of the second and t				жатания
U. C. P. C.	Spring	Summe	er F	'all V	Winter	Re	creation	S	S	F	W
Heavy Medium	Rb	R	b			*Camping		X	X	x	A. A
Light	- -			Rb	**************************************	Fishing, bo Fishing, sh		Lx	Х	Ж	
	•	Cutthron trou				Hiking Horseback r	riding			-	
	BT =	Brook :	trout,	Rb - Re	ainbow	Hunting, bi	g game	-			
		o, Br -				Hunting, up Nature stud		-			-
	game	fish)				Picnicking	•				
						Sight-seein Swimming	<b>u</b> g	-		-	
						Water skiin	l <b>g</b>				
REMARKS:						* Fee trai	ler park				

Pool developed by real estate corporation - fishery maintained and managed by corporation. Public angling for a fee.

		Priority		В	hCharl Di manne	
Name C	offeepot Reservoir	County		Lak	e	and the second second
Location	6 miles southwest of Pais	lev				Duk Industra
Township	35 S Range 18 E Sec. 8-9+	Ownership Private	& 1	USF	<u>S 1</u>	<u>and</u> s
	DESCRIPTI	ON				
Terrain	Flat mountain valley					
Cover ty	pe Open sage and grass la	nds				
Elevatio	n 5,020° Surface acres (2,000)	* Water quality Goo	d p	ote	nti	al
Existing	access Rangeland access ro	ads。				
	ANGLER NE	EDS				
Coop	erative arrangement for min	imum pool and publ	ic a	acc	<b>85</b> 5	<b>.</b>
	FISHERY					
Good	potential for trout fisher	у.				angan managanan p
	Spring Summer Fall Winter	Recreation				PORTE CONTRA
Heavy	Spring Summer Fall Winter	(Potential)	S	S	F	W
Medium		Camping	X	x	X	
Light		Fishing, boat	X	х	X	THE REAL PROPERTY.
	(Ct - Cutthroat trout, GT -	Fishing, shore Riking	X	X	Х	X.
	Golden trout, LT - Lake trout,	Horseback riding				
	BT - Brook trout, Rb - Rainbow	Hunting, big game	T		ж	
	trout, Br - Brown trout, K -	Hunting, upland game		Î	ocavidana.	
	Kokanee, Ww - Warm water	Nature study				
	game fish)	Picnicking	X	х	X	
		Sight-seeing			THE TRACE OF THE PARTY.	<b>  </b>
		Swimming Water skiine				

REMARKS: \* potential

This reservoir site has been considered by private irrigation interests. It would include flows from Coffeepot Creek and the Chewaucan River.

	Priority_	C	l t	
Name Cottonwood Meadows Lake	County	La	ke	ovákeze <u>t znachogen</u>
Location 16 miles northwest of	Lakeview	Oleranica (di malatri appressioni		
Township 38 S Range 18 E Sec.	7 Ownership USFS 1	and		
THECAD	TOMION			
<u>DESCR</u>	IPTION			
Terrain Moderate mountain slo	pes			
Cover type Pine forest	Qualifyerite regions a consequentique con consequente estate production de l'acceptant de l'ac	co sokonskippičnik busin		······································
Elevation 6,190' Surface acres 39	Water quality Exce	≥llen	t	
Existing access Graveled USFS	access road.			
ANGLE	R NEEDS			
Hard surface existing dirt ra	מיני מולוו			
maid suitace existing diff fa	m <b>P</b> 9			
FISH	ERY			
Bank and row boat fishery on	rainbow trout.			
	senter Mithigon (no Mai Staine Mai Fight Meile Chilliaghaidh Aibhrtaidh an bhailt an tha tha tha dhailleach			
Spring Summer Fall Wint	Recreation			
Heavy Rb		SS	5 F	W
Medium Rb	Camping	Annual Contract	x x	-
Light Rb	Fishing, boat	The state of the s	X X	-
(Ct - Cutthroat trout, GT -	Fishing, shore Hiking		X X	-
Golden trout, LT - Lake tro	9		х Т ж	-
BT - Brook trout, Rb - Rainb			X	1
trout, Br - Brown trout, K			new position	
Kokanee, Ww - Warm water	Nature study			
game fish)	Picnicking	x x	х х	
	Sight-seeing			
	Swimming		x I	
	Water skiing	I		

#### REMARKS:

USFS campground with dirt ramp on east side. Organizational camp on west side. No motorboat regulation in effect.

	F	riority_	Со	mple	te	
NameCottonwood Reservoir	C	County	L	ake		
Location 9 miles northwest of Lakes	view					
Township 38 S Range 19 E Sec. 29	Ownership _	Private	E	some	USFS	land
DESCRIPTION	N					
Terrain Moderate sloping mounts	ains		- Chinidae Car			
Cover type Rangeland sage with sca	attered Jur	niper		A. Colombia Colombia Colombia		
Elevation 5,070° Surface acres 1,152	Water quali	ty <u>Fair</u>	-tu	ırbid		
Existing access USFS timber access	road.					
ANGLER NEE	DS			•		
Adequate for present water conditi	ions.					
FISHERY						
Some public fishing on residual ra	ainbow that	: drift	dor	<i>i</i> n		
Cottonwood Creek.					Continues Contin	
Spring Summer Fall Winter	Reci	reation				
Heavy Medium Rb	Camping	Ī	<u>S</u>	SF	W	
	Fishing, boar	t [				
	Fishing, shor	re	X.	X X		
	Hiking Horseback ric	ding				
· · · · · · · · · · · · · · · · · · ·	Hunting, big			x		
	Hunting, upla	and game [				
	Nature study			_		
,	Picnicking Sight-seeing	þ				
	Swimming					
	Water skiine	Ì	7	x		

#### REMARKS:

Private irrigation reservoir that covers a parcel of USFS land. Drawdown low by fall. No minimum pool reserved. Turbidity curtails successful angling.

		Priority		Α		hade traveler sea
Name	Cox Creek flat	County	1	Lak	е	Tert Miller Hall Species
Location	17 miles northwest of Lak	<b>(ev</b> iew		North Configuration		September 1
Township	37 S Range 18 E Sec. 27-28	3 Ownership Private	<u>. l</u> a	and		
	DESCRIPTI	<u>on</u>				
Terrain	Rolling valley in mountain		-	10 menter (10 - 2	tware medical games	turnum en (tall)
Cover ty	pe Open range - sage and g	grass				
Elevation	n 5,640' Surface acres (300)	Water quality Excel	ller	ıt		eranikana.
Existin	access Improved forest ac	cess roads,			Resident Constitution	
:	ANGLER NE	EDS				
Coope	rative agreement for minimum	pool and public u	18e .	,		
	TO CHEEV					
C 4	FISHERY					
GOOG	ootential for trout fishery.					CONNCESSABILITY RANGE
	Spring Summer Fall Winter	Recreation		wider, Pt. morgues e	<del>Úseljú albernin</del>	edirectores (1887) (18
Heavy		(Potential)	S	S	F	W
Medium		Camping	X	X	Х	-
Light		Fishing, boat Fishing, shore	X	X X	X X	
	(Ct - Cutthroat trout, GT -	Hiking	H		<u> </u>	
	Golden trout, LT - Lake trout,	Horseback riding		entin ezye seperi	Complete State State Co.	
	BT - Brook trout, Rb - Rainbow	Hunting, big game			х	
	trout, Br - Brown trout, K -	Hunting, upland game		·	Seed of the second seco	
	Kokanee, Ww - Warm water game fish)	Nature study	<u> </u>			
	Rome ITAM	Picnicking Sight-seeing	Х	Ж	Х	
		Swimming		х	X	<u> </u>
		Water skiing		x	X	<u> </u>

#### REMARKS:

#### \* Potential

Thomas Creek flood control district is considering a multiple use reservoir under PL 566 for this site.

	PriorityA	
Name Cox Creek Reservoir	County <u>La</u>	ke
Location 8 miles north of Lakevi		
Township 38 S Range 20 E Sec. 4	& 5 Ownership Private lan	d .
DESCRIE	PTION	
Terrain Sloping hills		
Cover type Open range land		
Elevation 5,000 1 Surface acres (800	_) Water quality Excelle	nt
Existing access <u>Needs road devel</u>	opment	
ANGLER	NEEDS	
Cooperative agreement for minin		
Good potential for trout fisher	3 Y o	· see CC contraction was to Company to Company and State to
Spring Summer Fall Winter	Recreation (Potential) S S	G F W
Medium		K X
Light L L L	Fishing, boat X X X X	X X
(Ct - Cutthroat trout, GT -	Hiking	
Golden trout, LT - Lake trout	t, Horseback riding	
BT - Brook trout, Rb - Rainboy	Property and the second	X
trout, Br - Brown trout, K - Kokanee, Ww - Warm water	Hunting, upland game	
game fish)	Picnicking X X	x x
	Sight-seeing	
	Swimming	
	Water skiing	C X

#### REMARKS:

\* Potential

Thomas Creek flood control district is considering a multiple use reservoir under PL 566 for this site.

						Priority_	<del>Constitution and a</del>	С	****	
Name	Crane La	ke		<del></del>		County		Lak	e	
Location	12 mi	les eas	st of	Lakeviev			historia		M. Davidson Land	teristimanus en en en
Township	<u> 39 S</u> I	Range 22	E S	ec. <u>9-10</u>	Ownership	Private	<u>.</u> S	ome	US	FS
				DESCRIPT	ION					
Terrain	Small	valle	y in t	imbered	mountains			and the second second		
Cover ty	уре	Timber						Maria de la compansión de	and the second second	
Elevatio	on 4,500	<u>'</u> ±Surfa	ce acre	s <u>100+</u>	Water qual	ity <u>Go</u>	od			·
Existin	g access	None		·						<del>manicum</del>
				ANGLER NI	EEDS					
Acc	ess ove	r USFS	land	at some	time in fu	ture.				
				FISHERY						
	<b>.</b>			entiment in the second						
······································	Privat	e fishe	ery on	ly.			<del>C.A. O. P. P. P. P. P. P.</del>	<del>Lapas Sandya ya</del>		Direction (period)
the exception control and the		<del>iran qeribadi distantiya (</del> esta)	·				ntur storestenspi	Di Tuanta di Pody.	ings-clonesor.	ageran established
11	Spring	Summer	Fall	Winter	-	creation	<b>a</b>	6	T71	
Heavy Medium					Camping	tential	$\frac{S}{x}$	S x	F	W
Light					Fishing, bo	at	x	x	X	30000 per comme
	Constitution of the second	**************************************	understand and the second		Fishing, sh		х	Х	Х	Street Color of Street
		ıtthroat			Hiking					
•				ke trout,	Horseback r	- 20-				2000-00M
				-Rainbow	Hunting, bi				and the same of the	Americanium;
		Br - Br			Hunting, up		-		**************	····
		e, WW - I	valtn wa	ter	Nature stud	У				-
	game fi	1311)			Picnicking		-			
					Sight-seein Swimming	g		-	Primary parts	2 mm arbenned (Sec.)
					Water skiin	cr		-		DISTRIBUTION
					"GOET STITL	6			The second second	

REMARKS:

Private development on private land. Backs up on USFS property with special use permit.

		P	riority_		C		
Name C	rump Lake	C	ounty	L	ake		
Location	6 miles north of Adel						-
Township	38 S Range 25 E Sec.	Ownership _	BLM,	riv 1	ate, ands	St	tate
	DESCRIP	rion					
Terrain _	Flat, old lake bed						
Cover typ	e Marshy perimeter and	open sagebru	sh			*************	and a final
Elevation	4,425 Surface acres 3,20	O_ Water qualit	y Fai:	r-m	urky		**************************************
Existing	access Common use sites	along road at	water	ed	ge		Sandard Comp
	ANGLER 1	NEEDS					
	Additional parking and	ramp sites in	futur	9.			
	FISHER	Y					
	General production and the exchange and a						
Bank	and boat angling for war	m-water game	fish.				
						and and and	DOLLO CONTROL DE
	Spring Summer Fall Winter	Recr	<u>eation</u>				
Heavy				S	S	F	W
Medium	Wm	Camping				-	
Light	Wm Wm	Fishing, boat		X		X	THE PROPERTY OF
	/	Fishing, shor	<b>e</b>	X	×	Х	***************************************
	(Ct - Cutthroat trout, GT -	Hiking				-	
	Golden trout, LT - Lake trout						
•	BT - Brook trout, Rb - Rainbow	11.0			-	X	
	trout, Br - Brown trout, K -	Hunting, upla	na game			X	
	Kokanee, Ww - Warm water	* Nature study		X	X	X	
	game fish)	Picnicking		-			
		* Sight-seeing		X	X	X	***************************************
		Swimming		$\vdash$	-		
		Water skiing Waterfowl h		<b>  </b>		_	
REMARKS:		* Indian arti		ll		X	
		& water bi					

		Priority_	C
Name D	ead Horse Lake	County	Lake
Location	15 miles southwest of	Paisley	
Township	35 S Range 16 E Sec. 1	Ownership USFS lan	
	DESCRIPT	ION	
Terrain _	High gentle slopes		n and a state of grant property for a state of the state of
Cover ty	pe Lodge pole pine		
Elevation	n 7,300 Surface acres 30	Water qualityExce	llent
Existing	access USFS access road -	graveled	generationer til er oder tribusktiv hindyst statutskan av manne kommenne kommen.
	ANGLER N	EEDS	
	ng dirt bank should be dev	eloped into hard	
	FISHERY		
Bank a	and rowboat fishery on stoc	ked legal rainbow a	and residual
brook	trout.		annaka kalabahaha kalabaha kalabaha kalabahahan kalabahaha kalabahahaha kalabahaha kalabaha kalabaha kalabahah
Heavy Medium Light	Rb Bt  Rb Bt  (Ct - Cutthroat trout, GT - Golden trout, LT - Lake trout, BT - Brook trout, Rb - Rainbow trout, Br - Brown trout, K - Kokanee, Ww - Warm water	Recreation  Camping Fishing, boat Fishing, shore Hiking Horseback riding Hunting, big game Hunting, upland game Nature study	S S F W
	game fish)	Picnicking Sight-seeing Swimming Water skiing	x x

REMARKS:

Snowed in from November through June most years.

No motorboat regulation in effect.

Name	Drews	
s o decision de		

FISHERY: Primarily bank and tributary fishery for rainbow trout,

yellow perch and brown bullhead.

	Spring	Summer	Fall	Winter
Heavy				
Medium			A MARIE CONTRACTOR OF THE PROPERTY OF THE PROP	-
Light	Tr Ww	Tr Ww	The second secon	Tr

(Sa - Salmon, Tr - Trout,

Ww - Warm Water Fishes)

SKETCH

Seasons (Check)

RECREATION (Cheok)	Spring	Summer	Fall	Vinter
Boating, motor	x	X	ж	
Boating, non-motor	ж	X	X	
Camping, tent				
Camping, trailer				
Fishing, boat	x	X		
Fishing, shore	X	X		
Hiking				
Horseback riding				
Hunting, big game				
Hunting, upland game				
Hunting, waterfowl			x	
Nature study	-			
Picnicking	X	X	X	раниция
Sightseeing	January.	-		-
Skin and souba diving				
Swimming		X	X	
Water skiing		X	X	<u> </u>
Ice fishing				X

#### OTHER

Safety Problems:

Group Facilities:

#### REMARKS

Game Commission owns 14 acres on the southwest end of lake for access. Lake county cooperates with development and management.

	Priority_		В	m Constitute of man	
Name Duncan Reservoir	County _ I	ake	NEW HOUSENSON		
Location 7 miles southeast of Silv	er Lake community		transporte mode		Security populación
Township 29 S Range 15 E Sec. 9	Ownership BLM la	nd		ndi Athenone	
DESCRIPT	ION				
Terrain Rolling hills and broken	canyons		toman society and a		Doorgen well com
Cover type Open range with some j	uniper		hore to the s	en de la company	eters the makes of
Elevation 4,500'+Surface acres 33	Water quality Goo	d,	mur	ky	
Existing access <u>Umimproved range r</u>	oad		swapsus no		oliphania di dina Empire
ANGLER N	EEDS				
Sanitary facilities	needed in future.				
FISHERY	•				
Boat and bank fishing for rainb	ow when established	l "			Constantinuo
AND HER HOLD ON THE PROPERTY OF THE PROPERTY O		ternandantan		bookingsed tyse	anti-mental designation of the second
Spring Summer Fall Winter	Recreation				
Heavy Medium	(Potential) Camping	S	S	F	W
Light	Fishing, boat	х	х	х	
(a) a	Fishing, shore	x	х	X	
(Ct - Cutthroat trout, GT - Golden trout, LT - Lake trout,	Hiking Horseback riding	_			
BT - Brook trout, Rb - Rainbow	Hunting, big game			X	
trout, Br - Brown trout, K -	Hunting, upland game			Ж	
Kokanee, Ww - Warm water game fish)	Nature study Picnicking	$\vdash$			
Bome 1731)	Sight-seeing				$\vdash$
	Swimming				
	Water skiing				

#### REMARKS:

Game Commission and BLM cooperated recently to rebuild the dam. Plans call for restocking this pool in the spring of 1974.

	Priority Complete
Name Fish Lake	County <u>Lake</u>
Location 14 miles west of Lakeview	
Township 38 S Range 18 E Sec. 32 Owner	rship Private land
DESCRIPTION	
Terrain Steep mountain sides	
Cover type Timber	
Elevation 5,939 Surface acres 5.5 Water	quality Excellent
Existing access Private road to la	ike.
ANGLER NEEDS	
None at present	
FISHERY	
No public access. Private fishery	on rainbow.
Fishing  (Ct - Cutthroat trout, GT - Hiking  Golden trout, LT - Lake trout, Horsele  BT - Brook trout, Rb - Rainbow Hunting	g, boat g, shore  ack riding g, big game g, upland game study king seeing ng

REMARKS:

Private development for private use.

	Priority B
Name Foley Creek Reservoir	County <u>Lake</u>
Location 27 miles east of Paisley	
Township 33S Range 23 E Sec. 33 Owners	hip BLM lands
DESCRIPTION	
Terrain Rolling hills	
Cover type Range land sage & grass	
Elevation 5,000 + Surface acres (35+) Water q	uality Good, murky
Existing access Just off improved county (1	Hog Back) road.
ANGLER NEEDS	
Development of pool and facilities	· •
FISHERY	
Good potential for trout fishery.	
Spring Summer Fall Winter	Recreation
Heavy	
Medium   Camping	(Potential)S S F W
MediumCampingLightFishing,	
Light Fishing, Fishing,	boat x x x
Light Fishing, (Ct - Cutthroat trout, GT - Hiking	boat x x x shore x x x
Light Fishing,  (Ct - Cutthroat trout, GT - Hiking  Golden trout, LT - Lake trout, Horsebace	boat XXXX shore XXX
Light  Ct - Cutthroat trout, GT - Hiking Golden trout, LT - Lake trout, Horsebac BT - Brook trout, Rb - Rainbow Hunting,	boat x x x x shore x x x x x k riding big game x
Light  Ct - Cutthroat trout, GT - Hiking Golden trout, LT - Lake trout, Horsebac BT - Brook trout, Rb - Rainbow Hunting, trout, Br - Brown trout, K - Hunting, Kokanee, Ww - Warm water Nature s	boat x x x x shore x x x x x x x x x x x x x x x x x x x
Light  Ct - Cutthroat trout, GT - Hiking Golden trout, LT - Lake trout, Horsebac BT - Brook trout, Rb - Rainbow Hunting, trout, Br - Brown trout, K - Hunting, Kokanee, Ww - Warm water game fish)  Fishing, Fishing, Horsebac Hunting, Nature s	boat
Light  Ct - Cutthroat trout, GT - Hiking Golden trout, LT - Lake trout, Horsebace BT - Brook trout, Rb - Rainbow Hunting, trout, Br - Brown trout, K - Hunting, Kokanee, Ww - Warm water Nature s	boat

REMARKS:

\* Potential

	Priority C
Name Goose Lake	County Lake
Location 7 miles south of Lakeview	
Township 41 S Range 20 E Sec.	19 Tax Lot No.
Ownership Private land	Number of owners Many
DESCRIPTION	
<u>BISCALL FION</u>	
Terrain High wide valley	
Cover type Sage brush with some time	ber on west side.
Existing access Private except at s	tate park
Surface acres 339,120 Water quality Alka	aline Levels Minor fluct
Present stage of development State Park	at New Pine Creek
ANGLER NEEDS	<u>5</u>
Acquisition: acres,	of frontage
Type of conveyance	
Development:	
Boat ramp: Type Concrete (future	Number of lanes 2
Toilets Trails	Roads
Parking area; for cars	or car-trailer units
This site at the state park provide:	s dirt ramp access for the
minor recreation in preso	ent use.

Goose Lake Name Occasional boat fishing for resident rainbow up to 24 FISHERY & inches long - Poor angling except at mouths of larger tributaries. Spring Summer Fall Winter (Sa - Salmon, Tr - Trout, Ww - Warm Water Fishes) Heavy SKETCH Medium Light Rb Seasons (Check) Sommer RECREATION (Check) Boating, motor Boating, non-motor Ж Camping, tent Ж Ж ж Camping, trailer  $\mathbf{x}$ ж Ж Fishing, boat X Fishing, shore Hiking Horseback riding Hunting, big game Hunting, upland game Hunting, waterfowl Ж Nature study

#### OTHER

Picnicking

Swimming Water skiing

Sightseeing

Skin and souba diving

Safety Problems:

Shallow areas

x x

Ж

Group Facilities:

Group camping

#### REMARKS

Goose Lake State Park developed at New Pine Creek.

Good potential for additional boating recreation in future.

		Priority_	1945 C. 400 (C. 1945)	. ]	В	<del></del>
Name H	arris Reservoir	County	La	ake		
Location	22 miles west of Lakevie					-
Township	38 S Range 16 E Sec. 24 &	25 Ownership USFS 1	land	ls_	ed <del>a veroley</del> a	shar frict reconstructure
	DESCRIPTI	ON				
Terrain	Mountain valley			Tilend vote one	many w Dermous	
Cover ty	ype <u>Timber</u>					
Elevation	on 5,800' Surface acres *(38)	Water quality G	ood			
Existing	g access USFS access roads		ine decidence in a	ottorega a force	Marijani jepan	
	ANGLER NE	EDS				
	Cooperative minimum	pool and public ac	ces	s.		
,	FISHERY					
Erro	-11ant traut Clahamy metanti	la1				
EXC	ellent trout fishery potenti			mijeratijoms gang		
CLASSICAL PROPERTY OF THE PROP		Recreation		n Dadellantiables	to the contract of the contrac	
Heavy	Spring Summer Fall Winter	Potential	s	S	F	W
Medium		Camping	x	X	х	
Light		Fishing, boat Fishing, shore	X	X	X	
	(Ct - Cutthroat trout, GT -	Hiking	X	<u> </u>	X.	
	Golden trout, LT - Lake trout,	Horseback riding				-
•	BT - Brook trout, Rb - Rainbow	Hunting, big game			X	
	trout, Br - Brown trout, K -	Hunting, upland game			-	
	Kokanee, Ww - Warm water game fish)	Nature study Picnicking			Property Company	
	J	Sight-seeing			and marketing	
	•	Swimming				
		Water skiing			aprovene a la consensa	

REMARKS:

<sup>\*</sup> Potential size.

						Priority_		C		
Name Ha	art Lak	:e		_		County		Lak	е	electronic de la constante
Location	2	miles e	ast o	f Plush			on and other			
Township	37 S	Range 2	4 E S	2C.	Ownershi;	p BLM & 1	ori	vat	e l	ands
				DESCRIP	<u>rion</u>					
Terrain	Flat	, old l	ake b	e d						
e					open sagebr	nsh.				TO STATE OF THE PARTY OF THE PA
									amenija kanada septe	
Elevation	1 4,42	5' Surfac	ce acre	s <u>10,3</u>	68 Water qua	lity Fair	r,	mur	kу	
Existing	access	Common	use :	sites a	long road a	t water	edg	e.		
				ANGLER	NEEDS					
	Add	itional	park:	lng and	ramp sites	in futu	re.			
				FISHER	Ϋ́					
					A diament					
Ban	k and	boat an	gling	for wa	rm-water ga	me fish.				
Commission of the Commission of the Commission of Commissi	ones per a promo a al-mei de de la militario de maio			Charles Consequed and Consequence of the State of Consequence of Consequ	rather and color of the second se		<del>agrouposa n</del> o			) acting particular
genous pomento mentine de la libraria que maioria, mentine e la libraria de la libraria de la libraria de la l	Spring	Summer	Fall	Winter	and the region of the second	ecreation				
Heavy					·		S	S	F	W
Medium	Wm				Camping		-			
Light		<u> </u> Wm	Wm		Fishing, b		X	X	X	-
	(02 0		A	CIM.	Fishing, s	nore	<del>  x</del>	X	Х	-
	•	utthroat	-		Hiking		-		AND DESCRIPTION OF THE PARTY.	-
		trout,				-	-	DECEMBER OF THE PARTY.	X	ļ
·		rook tro					-			ļ
		Br - Bro			Hunting, u		-	artimetro con	36	-
		e, WW - V	astm ms	cer	* Nature stu	•	X	X	X	ļ
	game f	ran)			Picnicking				-	-
					* Sight-seei	ng	X	Ж	X	<b></b>
					Swimming					
					Water skii			L		
REMARKS:					Waterfowl	_	L	L	X	
					*Indian ar					
					& water	birds				

							Priority_		В		
Name H	leart La	ke	l populación de la companya de la co				County	]	Lake	3	
Location	24 п	iles	west	of I	Lakeview	Dan de la grante de la compactica de la co					
Township	38 S F	lange _	16 E	Sec.	. 21	Ownersh	ip <u>USFS la</u>	and	5		
				DI	ESCRIPTION						
Terrain .	Mod	erate	ly sl	Lopin	ng mount	ains		· · · · · · · · · · · · · · · · · · ·			annamenta: 53
Cover ty	pe Pin	e for	est								gorpougus
Elevation	n <u>5,780</u>	Surf	ace ac	res	19	Water qu	ality Exce	211	ent		<del>*************************</del>
Existing	access	Unim	prove	ed t	imber ac	cess ro	ad for one	e m:	ile	9 ************************************	-
		•.		<u>A</u> 1	NGLER NEEL	<u>os</u>		11.			,
Road	limprov	ement	and	a bo	oat ramp	in fut	ure.				
				]	FISHERY						÷
Bank	and row	boat	for	koka	anee and	rainbo	) <b>W</b> .	Or The Park			Chronitonic (1888)
unicalizates concentration of the second	enggos ing major no article and an agreement								ologopopologopo	00000000	, Cristo e Zapogov
	Spring	Summer	Fa.	L1 Y	Winter		Recreation				
Heavy	Ko							S	S	F	W
Medium		77 701				amping	<b>.</b>	-		<b>AND</b> CO 1970	
Light	Rb	Ko Rb	Ko	Rb	SALES CONTRACTOR OF STREET	rishing, rishing,		X	The second second	X	
	(Ct - Cu	tthroe	t tro	ıt. G		liking	BHOTE	X	X	X	
	Golden					lorseback	riding				
	BT - B						big game			Х	
	trout,				, K - F		upland game				
	Kokane		Warm	water		Tature st	•			ac temport	
	game fi	.sh)				Picnickir	_			and the second	
						Sight-see	eing	-	-	WASID CAPEVANA	
						Swimming Vater ski	ino	<b>—</b>	<del>  </del>		<b>!</b>
					•	· · · · · · · · · · · · · · · · · · ·	B	L		L	L

#### REMARKS:

Road muddy in early spring.

No motor boat regulation in effect.

No improved facilities.

	Priority Complete
Name Holbrook Reserveir	County Lake
Location 26 miles west of Lakeview	
Township 38 S Range 16 E Sec.17 & 20 Owners	ship Private & USFS lands
DESCRIPTION	
Terrain Rolling mountain valley	
Cover type Timber, sage and grass	
Elevation 5,400° Surface acres 160± Water	quality <u>Poor - murkey</u>
Existing access USFS access roads	
ANGLER NEEDS	
No change at present	· o
FISHERY	
Irrigation drawdown curtails fish	ery production.
BT - Brook trout, Rb - Rainbow Hunting	, boat , shore  ck riding , big game , upland game study ing eeing

#### REMARKS:

Full utilization from this reservoir leaves full pool in Lofton Reservoir.

	Priority B
Name Lofton Reservoir	County Lake
Location 24 miles west of Lakeview	
Township 38 S Range 16 E Sec. 22	Ownership USFS land
DESCRIPTION	
Terrain Rolling mountains	
Cover type Pine timber	
Elevation 6,130' Surface acres 41.4 W	ater quality Excellent
Existing access <u>USFS access road - gr</u>	aveled.
ANGLER NEEDS	•
Dirt ramp should be hard surfaced.	
FISHERY	
Good bank and row boat fishery on b	rook trout and rainbow.
Some brown bullhead.	portant for the republic representative over the republic red and a re
Spring Summer Fall Winter	Recreation
Heavy Rb-Bt Ca	mping SSFW
	mping   X X X   Shing, boat   X X X
	shing, shore   x   x   x
•	king xxx
	rseback riding
	nting, big game x
	nting, upland game
	cnicking   x x x
· · · · · · · · · · · · · · · · · · ·	ght-seeing
Sw	rimming x
We	ter skiing

#### REMARKS:

Weed problem around edge.

Occasional waterfowl hunting in vicinity.

Existing minimum pool agreement between private party, Oregon State Game Commission and U. S. Forest Service.

		Priority		omp	let	8
Name	Lucky Reservoir	County		<u>Lak</u>	8	
Location	6 miles southwest of Adel	community				
Township	40 S Range 23 E Sec. 10	Ownership <u>BLM</u>	lan	ds		
	DESCRIPTI	ON				
Terrain ,	Low rolling hills					
Cover ty	pe Open range land - som	e juniper				
Elevatio	n 5,740° Surface acres 5.5	Water quality Fair	-mu	rky		
Existing	access Unimproved range a	nd powerline road.				
	ANGLER NE	EEDS				
Adequa	ate for present water condi	tions.				
	FISHERY					
Light	fishery on rainbow up to 1	6 inches in length	6			
			<del>Viene en de</del>			S CERTIFICATION CONTRACT
	Spring Summer Fall Winter	Recreation				
Heavy		a .	S	S	F	W
Medium Light	Rb Rb Rb	Camping Fishing, boat			***************************************	-
22-6,110		Fishing, shore	X	ж	х	-
	(Ct - Cutthroat trout, GT -	Hiking				Taxana da sa
	Golden trout, LT - Lake trout,	Horseback riding		A	<u></u>	-
•	BT - Brook trout, Rb - Rainbow trout, Br - Brown trout, K -	Hunting, big game	-	priperture,	X	-
	Kokanee, Ww - Warm water	Hunting, upland game Nature study				-
	game fish)	Picnicking	-			1
		Sight-seeing				
		Swimming				
•		Water skiing				

#### REMARKS:

Murky water curtails angler success. Reservoir supports good population of fish. Developed for stock water. No developed facilities.

	Priority Co	mplete
Name Mule Lake	CountyI	_ake
Location 2 miles east of Lake Aber		Spiralinintaeliganii suomasta ytäynmäätäesäynnä
Township 34 S Range 22 E Sec. 30	Ownership <u>BLM land</u>	
DESCRIPTIO	<u>N</u>	
Terrain Rolling hills		Right-Tomogram(sakstas) zaveleti stati suurassassa sundataab
Cover type Open range with sage an	nd grass	
Elevation 5,600' Surface acres 80	Water quality poor	- turbid
Existing access <u>Unimproved range ac</u>	cess road off county	Hog Back road.
ANGLER NEE	<u>DS</u>	
Adequate for present condition of	water.	
FISHERY		
GHEZHI GAY © GYCCUTGU UTGUNO		
Light spring fishery from bank for	r rainbow trout.	distribution of section expressions (see Assertations)
	Recreation	and a state of the section of the se
Spring Summer Fall Winter Heavy	Conscionant Device of Conscionant Conscion	S F W
Light Rb	Camping Fishing, boat X	
(Ct - Cutthroat trout, GT -	Hiking	
BT - Brook trout, Rb - Rainbow	Horseback riding Hunting, big game	X
Kokanee, Ww - Warm water	Hunting, upland game Nature study	
·	Picnicking Sight-seeing	
	Swimming Water skiing	

#### REMARKS:

Water turbidity limits angling success on this lake.

No developed recreation facilities.

	Priority Complete
Name Overton Pond	County Lake
Location 15 miles north northeast of L	akeview
Township 37 S Range 21 E Sec. 10 Owner	ership <u>USFS land</u>
DESCRIPTION	
Terrain Moderately sloping mountains	
Cover type Pine forest	
Elevation 5,000 surface acres 5 Wate:	r quality <u>Excellent</u>
Existing access Improved USFS access ro	ad
ANGLER NEEDS	
Adequate when fishery established.	
FISHERY	
A rainbow fishery is being developed b	y Game Commission in
this newly developed pond.	
Spring Summer Fall Winter	Recreation
	tential) SSFW
Light Fishi	ng, boat
Fishing (Ct - Cutthroat trout, GT - Hiking	ng, shore XXX
	back riding
BT - Brook trout, Rb - Rainbow Huntin	ng, big game x
	ng, upland game
<b>\</b>	e study
•	cking -seeing
Swimm	
Water	skiing [ ]

#### REMARKS:

USFS development for fire suppression.

Tables and sanitation facilities developed.

	Priority B
Name Priday Reservoir	County Lake
Location 6 miles south of Plush	
Township 37 S Range 24 E Sec. 21-28 Ownershi	p BLM and private land
DESCRIPTION	
Terrain Large valley floor against rimroc	ck slopes.
Cover type Range land sage	
Elevation 4,650' Surface acres 210 Water qua	ality Good-murky
Existing access County gravel road.	pro-Augustens der Siden heindemsgenichte Martinstänstör ist. Nationsspieliges der emptapholipes ihr michen besodens er
ANGLER NEEDS	
Sanitary facilities needed.	
	•
FISHERY	
Primarily a bank fishery on good sized cut	tthroat and rainbow.
Spring Summer Fall Winter	Recreation
Heavy Medium Ct Rb Ct Rb Camping	SSFW
Light CtRb Ct Rb Fishing, b	
Fishing, s (Ct - Cutthroat trout, GT - Hiking	shore X X X
Golden trout, LT - Lake trout, Horseback	riding
BT - Brook trout, Rb - Rainbow Hunting, h	Contractive in the contractive i
trout, Br - Brown trout, K - Hunting, u Kokanee, Ww - Warm water Nature stu	upland game x
game fish) Picnicking	
Sight-seei	
Swimming Water skii	ing

#### REMARKS:

Privately developed reservoir drawn down in summer for irrigation. No developed facilities to date.

Some ice-fishing in winter.

		Priority_		A	National Constitution	
Name Qu	arter Reservoir	County	]	Lak	2	
Location	5 miles southeast of Lake Abert			www.company.com		
Township	35 S Range 22 E Sec. 20 Ownershi	p Private	e la	and		
	DESCRIPTION					
Terrain	High rolling hills					
Cover ty	pe Open range			o Tombeddier		animatical
Elevatio	n 5,000' Surface acres 10+ Water que	lity Exce	e11	ent		
Existing	access Unimproved BLM and private	roads.				Doctoon win
	ANGLER NEEDS					
	rative access agreement for developm Road improvement.	ent and pu	ubl:	ic		
	FISHERY					
Appara	nntly good potential for trout.					
					historial de la composition de la comp	Michael California (Cara
	Spring Summer Fall Winter	Recreation		_		
Heavy	(Potent	•	Austrana	S	<del></del>	W
Medium Light	Camping Fishing, N		X	X	X	
TITRILL	Fishing, a		ж	X	Ж	
	(Ct - Cutthroat trout, GT - Hiking		-	-		
	Golden trout, LT - Lake trout, Horseback		1			
	BT - Brook trout, Rb - Rainbow Hunting, h	<del>-</del>			ж	
	trout, Br - Brown trout, K - Hunting, w	ipland game			ж	
	Kokanee, Ww - Warm water Nature stu	•				
	game fish) Picnicking	.,				
	Sight-seei	ing				
	Swimming	a		<u></u>		
	Water skir	rng				

#### REMARKS:

It is presently utilized for irrigation by owner.

<sup>\*</sup> Dam washed out - could provide 30 to 40-acre pool with development.

	Priority B
Name Rabbit Creek Reservoir	CountyLake
Location 3 miles east of Lake At	ert
Township 35 S Range 22 E Sec.	Ownership <u>BLM lands</u>
DESCRIF	TION
Terrain Rolling hills broken ca	inyons.
Cover type Range land sage.	
Elevation 5,000'+ Surface acres (30+	) Water qualityGood
Existing access Unimproved range	
ANGLER	NEEDS
Reservoir	development.
FISHE	R <b>Y</b>
Good potential f	or trout fishery.
Heavy Spring Summer Fall Winter	Recreation SSFW
Medium	Camping x x x
Light	Fishing, boat
(Ct - Cutthroat trout, GT -	Hiking
Golden trout, LT - Lake trout	
BT - Brook trout, Rb - Rainboy	
trout, Br - Brown trout, K - Kokanee, Ww - Warm water	Hunting, upland game x Nature study
game fish)	Picnicking
, ,	Sight-seeing
	Swimming
	Water skiing

# REMARKS:

\* Potential

Good source of runoff water presently unutilized.

	Priority_	В		<b>ک</b> یبیور
Name Renner Lake	County	La	ke	
Location 19 miles southwest of Lakeview				naro
Township 41 S Range 18 E Sec. 20 Ownership	Private	road		
DESCRIPTION				
Terrain Rolling hills				
Cover type Open grass range and coniferous	timber.			Elekto
Elevation 4,960 '+Surface acres 350+ Water qual	ity Good	1		hano .
Existing access Private road.				
ANGLER NEEDS				
Cooperative access agreement for public use	<b>∌</b> ∘			
FISHERY				
Respectable private trout fishery in past.	Not pre	sentl	y ope	n
to public.				
Spring Summer rail winter	creation			
Heavy (Potentia	al)	S S	Contraction of the second	r manus j
Medium Camping Light Fishing, bo	at.	X X	X	
Fishing, sh		x x	ж	100000
(Ct - Cutthroat trout, GT - Hiking	1			
Golden trout, LT - Lake trout, Horseback r				
BT - Brook trout, Rb - Rainbow Hunting, bi			Ж	
trout, Br - Brown trout, K - Hunting, up Kokanee, Ww - Warm water Nature stud			X	-
game fish) Picnicking	y	жж	ж	-
Sight-seein	g			
Swimming			Ì	
Water skiin	g			

REMARKS:

		Priority	A
Name Ro	paring Springs Reservoir	County	Lake
Location	10 miles northwest of A	del community	no de porte de la composição de contracto de
Township	38 S Range 23 E Sec. 20-29	9 Ownership Private	aland
	DESCRIPTI	ON	
Terrain	Rolling rangeland and	rocky drainages.	
•	rpe Open sage and scattere		politika a a a a a a a a a a a a a a a a a a
Elevatio	on 4,500'+ Surface acres *(80+)	Water quality Excel	llent-springs
Existing	access Private and BLM uni	mproved range roads	6 •
	ANGLER NE	EEDS	
Acqui	sition and development of r	eservoir.	
	,		
	FISHERY		
Poten	tially an excellent trout f	ishery.	
	Spring Summer Fall Winter	Recreation	
Heavy Medium		(Potential) Camping	SSFW
Light		Fishing, boat	жх
	(Ct Coattherent trees CD	Fishing, shore	XX
	(Ct - Cutthroat trout, GT - Golden trout, LT - Lake trout,	Hiking Horseback riding	
	BT - Brook trout, Rb - Rainbow	Hunting, big game	x
	trout, Br - Brown trout, K -	Hunting, upland game	х
	Kokanee, Ww - Warm water game fish)	Nature study Picnicking	
	Econo 1 + 231 /	Sight-seeing	
		Swimming	
		Water skiing	

#### REMARKS:

Potential pool size.
The State Game Commission has been interested in this site for several years. Problems involving water rights and ownerships have stalled development opportunities.

<b>!</b>	Priority	В	
Name Sid Luce Reservoir	County	Lak	Ce .
Location 10 miles northwest of Plu	sh		en Carre Choose da la
Township 36 S Range 22 E Sec. 14	Ownership BLM lan	d	
DESCRIPTI	ON		
Terrain High table land and ri	mrock		
Cover type Open rangeland			
Elevation 5,610 + Surface acres 56.5	_ Water quality _ Good	l-murky	7
Existing access Unimproved road over	private and feder	al lar	nds.
ANGLER NE	EDS		
Sanitary facilities as public pre	ssure increases.		
FISHERY			
Bank and small boat fishery for m	rainbow trout.		
Spring Summer Fall Winter	Recreation		
Heavy		SS	F W
Medium Rb Rb Rb	Camping Fishing, boat	K K	x
DIS 110	Fishing, shore	R K	ж
(Ct - Cutthroat trout, GT -	Hiking		
Golden trout, LT - Lake trout,	Horseback riding		27
BT - Brook trout, Rb - Rainbow trout, Br - Brown trout, K -	Hunting, big game Hunting, upland game		X X
Kokanee, Ww - Warm water	Nature study		
game fish)	Picnicking		
-	Sight-seeing		
	Swimming Water skiing		
	WHILET SKIITIE	E 8	

#### REMARKS:

Privately developed for irrigation - ample minimum pool maintained.

Cooperative access agreement between private road owner and Game
Commission.

	Priority_	В	Paristanços en anguesa que es
Name Silver Creek Diversion Rese	rvoir County	Lake	
Location 3 miles south of Silve	r Lake community	macalas susum migras sa anches adapter gazza	DOCKES OF EMBEROOUS ASSESSMENT
Township 29 S Range 14 E Sec. 5	Ownership Private	e & BLM	lands
DESCRIP	TION		
Terrain Rolling hills and ri	mrocks	Constantis sugarahyuntahan yang sa	
Cover type Open rangeland - sag	ebrush, grass and jur	niper	
Elevation 4,500' Surface acres 30	Water quality Exce	ellent	ESTANDER CRIPATOR NO CONTRACTOR NO CONTRACTO
Existing access Unimproved BLM r	ange road.		
ANGLER	NEEDS		•
Improved boat ramp, road and san	itary development.		
FISHER	<u>Y</u>		
Bank and pack boat fishery on ra	ainbow and brook tro	out.	
Spring Summer Fall Winter	Recreation		
Heavy	<b>Q</b>	SS	F W
Medium Light Rb Bt Rb Bt Rb Bt	Camping Fishing, boat	x x	х
tweature-autocompanishment automous and management and an automous	Fishing, shore	хх	х
(Ct - Cutthroat trout, GT -	Hiking		
Golden trout, LT - Lake trout		-	
BT - Brook trout, Rb - Rainbow trout, Br - Brown trout, K -	Hunting, big game Hunting, upland game		X
Kokanee, Ww - Warm water	Nature study		
game fish)	Picnicking		
	Sight-seeing		
	Swimming		
	Water skiing		

#### REMARKS:

Privately developed \_rrigation diversion point for Silver Lake irrigation district. Not drawn down as the reservoir is used to bring water up to ditch elevations.

	ompl	Let	)
Name Slide Lake County	Lak	ce_	
Location 10 miles west of Paisley			hybrida di disente
Township 33 S Range 17 E Sec. 20 Ownership USFS lands	3		
DESCRIPTION			
Terrain Moderate mountain slopes			
Cover type Pine forest	-		
Elevation 5,970 Surface acres 3 Water quality Excell	lent	•	
Existing access Forest access road to within 200 yards			
ANGLER NEEDS			
Adequate at present.			
FISHERY			
Bank or pack boat fishery on rainbow and brook trout.			2010-1014-170ED
Spring Summer Fall Winter Recreation			
Heavy RbBt S Medium Camping	S	F	W
Medium Camping Light Rb Bt Rb Bt Fishing, boat x	x	X	
Fishing, shore x	ж	Х	
(Ct - Cutthroat trout, GT - Hiking   x	ж	<u> </u>	
- demonstrately			
Golden trout, LT - Lake trout, Horseback riding		A.	
Golden trout, LT - Lake trout, Horseback riding BT - Brook trout, Rb - Rainbow Hunting, big game		X	
Golden trout, LT - Lake trout, Horseback riding BT - Brook trout, Rb - Rainbow Hunting, big game trout, Br - Brown trout, K - Hunting, upland game Kokanee, Ww - Warm water Nature study		K	
Golden trout, LT - Lake trout, Horseback riding BT - Brook trout, Rb - Rainbow Hunting, big game trout, Br - Brown trout, K - Hunting, upland game Kokanee, Ww - Warm water Nature study game fish) Picnicking		K	
Golden trout, LT - Lake trout, Horseback riding BT - Brook trout, Rb - Rainbow Hunting, big game trout, Br - Brown trout, K - Hunting, upland game Kokanee, Ww - Warm water Nature study		K	

REMARKS:

No developed facilities.

		Priority_	C
Name S	South Arm Reservoir	County	Lake
Location	25 miles southwest of Lab	ceview	OR ECHNOLOGY OF THE STATE OF THE
Township	40 S Range 16 E Sec. 22	Ownership Privat	e land
	DESCRIPTI	ON	
Terrain	Moderate mountain slop	Des	
Cover ty	pe Pine forest		
Elevatio	n 5,310' Surface acres 40	Water qualityQue	stionable
Existing	access Unimproved private	e road	
	ANGLER NE	HEDS	
Cooper establ	rative access agreement for ished.  FISHERY		ery can be
Stunte	ed bullhead population. No	public fishery.	tioner film d'Etal est publiche en Elle volcher region deux epitres accomptes systematiques ch
Heavy	Spring Summer Fall Winter	Recreation (Potential)	S S F W
Medium Light		Camping Fishing, boat	ххх
TIRILO		Fishing, shore	X X X
	(Ct - Cutthroat trout, GT - Golden trout, LT - Lake trout,	Hiking Horseback riding	
	BT - Brook trout, Rb - Rainbow	Hunting, big game	х
	trout, Br - Brown trout, K -	Hunting, upland game	
	Kokanee, Ww - Warm water game fish)	Nature study Picnicking	
	•	Sight-seeing	
		Swimming Water skiing	
		March SKIIIIR	<u> </u>

#### REMARKS:

Private irrigation development. Drawdown not severe. Unsuccessful attempts to establish trout population.

		Priority_		E		
Name	Spalding Reservoir	County	I	Lak	9	
Locati <b>o</b> n	27 miles east of Adel					
Township	39 S Range 28 E Sec. 13	Ownership <u>BLM 1</u> 2	and			
	DESCRIPTI	CON				
Terrain	Low rolling hills					
	pe Open range					
Elevatio	on 5,000' Surface acres 15	Water quality Goo	od			· · · · · · · · · · · · · · · · · · ·
Existing	access Unimproved range a	access road.	one and the state of the state			
	ANGLER NE	EEDS				
	Sanitary develops	nent in future.				•
	:					
	FISHERY					
Bank	fishery on "Eagle Lake" stra	ain of rainbow.	alman agus ésc			The state of the s
	Spring Summer Fall Winter	Recreation				
Heavy	Spring Schmidt Tell Willow		S	S	F	W
Medium	Rb	Camping				
Light	Rb Rb	Fishing, boat		************		
	(Ct - Cutthroat trout, GT -	Fishing, shore Hiking	ж	X	X	
	Golden trout, LT - Lake trout,	Horseback riding	$\vdash$	at was a second	-	<u></u>
	BT - Brook trout, Rb - Rainbow	Hunting, big game		OLIVACO CONTRACTOR	X	
	trout, Br - Brown trout, K -	Hunting, upland game			ж	
	Kokanee, Ww - Warm water	Nature study				
	game fish)	Picnicking				
		Sight-seeing				
		Swimming Water skiing		<del>des es Company</del>	restante de la constante de la	<b></b>

# REMARKS:

Pool shallow and has weed problems.

Developed for wildlife and stock water.

No developed facilities.

		Priority	Comp	let	8
Name Se	quaw Lake	County	La	ike	<del>digitalis de Caraco</del>
Location	7 miles due north of Su	mmer Lake community	7 5		
Township	29 S Range 16 E Sec. 11	Ownership BLM la	and		
	DESCRIPT	ION			
Terrain	Rolling range land aga	inst rimrock slopes	5		
Cover ty	pe Sage and grass				
Elevation	on 4,900' Surface acres 6	Water qualityPoor	? - tu	ırbi	<u>d</u>
Existing	access BLM range access	dirt road.			CONCESSION OF THE PARTY OF THE
	ANGLER N	<u>TEDS</u>			
	Adequate for present	water conditions.			
	FISHERY				
. Т	ight bank fishery on modera	to nonulation of re	ainhau	J.	
	1 1 1 1 1 1 1 1 1 1 1 1 1 1 1 1 1 1 1	:	XIIIOU	v e	
drouges/commongraphy-the-most used		Recreation	a estimate de la companya de la comp		
Heavy	Spring Summer Fall Winter	eleccodrume distributere grapping della ficial y construence della ficial della fic	S S	F	W
Medium Light	Rb Rb Rb	Camping Fishing, boat		-	-
11E.110	Continues and the continues that the continues the continues of the continues that the continues the continues the continues that the continues the continues that th	Fishing, shore	ж	х	
	(Ct = Cutthroat trout, GT =	Hiking		-	
	Golden trout, LT - Lake trout, BT - Brook trout, Rb - Rainbow	Horseback riding Hunting, big game		x	
	trout, Br - Brown trout, K -	Hunting, upland game			
	Kokanee, Ww - Warm water	Nature study		-	
	game fish)	Picnicking Sight-seeing	<b></b>	<b>-</b>	<del>  </del>
		Swimming		-	
		Water skiing			-

REMARKS:

Water turbidity curtails angling success. No developed facilities.

	Priority	A
Name Summer Lake	County	Lake
	egist ligat kradisse inne inne inne inne oli protogram en erkinada i franciscio estimostimostimostimostimosti Na elemente in elemente in la elemen	
Location Near community of Summe:	r Leke	
Township 30 S Range 16 & 17ESec.  State Game Commission and	Tax Lot No.	
Ownership private lands	Number of ow	ners <u>Several</u>
	**	
DESCRIPTION	V see	
Terrain Flat fields and marsh		
Cover type Grass, tules and open	water.	gichter Anne Offician anne gann eine eine gedoste absolute er gedoste Diction er mit plante eine eine eine ein
Existing access Off State Highway 3		united discharation (Control Control Control Control
Surface acres Water quality Good	to alkali Levels	Variable
Present stage of development Upper end	managed as waterf	owl area.
ANGLER NEE	<u>DS</u>	
007 8		
Acquisition: 887 * acres, of the second seco	marsh land	_ of frontage
Type of conveyance Fee	purchase	
Development:		
Boat ramp: Type	Number of	lanes
Toilets X Trails	Roads	
Parking area X; for car	s or car-	trailer units
This site provides approximately 12,	000 man davs of r	ecreation
annually including waterf		
and associated use.		
Area of private land remaining in	side boundary of	wildlife ar

Name Summer Lake

FISHERY: Ana Reservoir as a primary source of water has a fishery described under its own heading. Fishing is of little consequence

in the marsh and not available in Summer Lake.

	Spring	Summer	Winter
Heavy			
Medium			
Light			

(Sa - Salmon, Tr - Trout,

Ww - Warm Water Fishes)

SKETCH

Seasons (Check)

# RECREATION (Check)

Boating, motor Boating, non-motor Camping, tent Camping, trailer Fishing, boat Fishing, shore Hiking Horseback riding Hunting, big game X Hunting, upland game X Hunting, waterfowl X Nature study x Picnicking X Ж Sightseeing Skin and scuba diving Swimming Water skiing

\* Waterfowl & shore birds

#### OTHER

Safety Problems:

Group Facilities:

#### REMARKS

The main body of Summer Lake plays little importance for recreation. The wildlife area, however, draws hunters statewide for ducks and especially snow geese hunting early in the waterfowl season.

		Priority_		A		
Name Sw	vamp Creek Reservoir	County	I	Lake	9	<del>Detothekeljingså</del>
Location	n 22 miles northwest of La	keview				
Township	36 S Range 18 E Sec. 15	Ownership USFS 1	and			
	DESCRIPTI	CON				
Terrain	Moderate mountain slopes				n e Sakane	
Cover ty	ype Pine forest					electros rations
Elevatio	on 5,500'+Surface acres * (80+)	Water quality Exc	elle	ent	CINCLE INTERNAL	
Existing	g access Improved USFS acce	ss road				
	ANGLER NE	EDS				
	Development of	pool and faciliti	es.			
	FISHERY					
Góc	od potential for trout fishe	ry.				فساؤسسس
	Spring Summer Fall Winter	Recreation				
Heavy		(Potential)	<u>S</u>	S	F	W
Medium		Camping	<del></del>		X	-
Light	NAME AND ADDRESS OF THE PROPERTY OF THE PROPER	Fishing, boat Fishing, shore	<del> </del>	X	X X	-
	(Ct - Cutthroat trout, GT -	Hiking	<del></del>	$\frac{x}{x}$	X	
	Golden trout, LT - Lake trout,	Horseback riding	TŤ		de militarione	
	BT - Brook trout, Rb - Rainbow	Hunting, big game			Х	
	trout, Br - Brown trout, K -	Hunting, upland game			Х	
	Kokanee, Ww - Warm water	Nature study				
	game fish)	Picnicking	X	х	X	-
		Sight-seeing			Assessed by	
		Swimming Water skiing	$\vdash$	X		

#### REMARKS:

#### \* Potential

Cooperative Oregon State Game Commission - U.S. Forest Service development under present consideration.

÷	Priority Complete
Name Thompson Valley Reservoir	County Lake
	•
Location 13 miles south of Silver Lake	community.
Township 30 S Range 14 E Sec. 20	Tax Lot No. Many
Ownership Private & US Forest Service 1	and Number of owners Several
DESCRIPTION	
DEN GILL F 11UN ODDINGEREN GEREN GER	
Terrain Open valley in rolling hills	s at 4,950' elevation
Cover type Pine forest and open range.	
Existing access Improved U.S. Forest acc	cess roads
Surface acres 2,550 Water quality Good	Levels Fluctuates
Present stage of development Two USFS camp	grounds with concrete ramps.
ANGLER NEEDS	
Acquisition:acres,	of frontage
Type of conveyance	
Development:	
Boat ramp: Type	Number of lanes
Toilets Trails R	loads
Parking area; for cars or	car-trailer units
This site has adequate ramps and boat de	ocks for angler use to date.
Additional facilities will be needed	d as future pressure develops

FIGHEDY.	Improving	fisherv	from	hoat	and	hank	for	rainhow	trout.
LTOUDUIL	TIMOLOATHS.	TTRHELA	TIOM	ovat	$\alpha$	COLUR	101	Idinoom	CI CUC.

	Spring	Summer	Fall	Winter
Heavy				
Medium	·			
Light	Rъ	Rb	Rb	Rb

(Sa - Salmon, St - Steelhead, Tr - Trout, Sg - Sturgeon, Ww - Warm Water Fishes)

SKETCH

# Seasons (Check)

RECREATION (Check)	Spring	Summer	Fall	Winter
Boating, motor				
Boating, non-motor	X	х	х	
Camping, tent	ж	х	ж	х
Camping, trailer	ж	Ж	х	X
Fishing, boat	ж	ж	х	
Fishing, shore	ж	х	Ж	
Hiking				
Horseback riding				
Hunting, big game			Х	
Hunting, upland game			- Contractor	
Hunting, waterfowl			Ж	
Nature study	X	Х	X	
Picnicking	X	х	x	
Sighteeeing				
Skin and souba diving				
Swimming				
Water skiing				

#### OTHER

Indian artifact

hunting

Safety Problems: Some underwater snags

Group Facilities: Group camping

REMARKS Irrigation source for Silver Lake Irrigation District Drawdown has not compromised fishery in recent history.

10 MPH speed limit in effect.

Rough fish control planned by Game Commission in fall of 1973. Ice fishing is popular at times.

	•			Priority	Comple	te
Name	Warner pond	No. and the second seco		County	Lake	,
Location	13 miles north	east of Plu	ash	. Tilbrownij switzenskijenskij och kit kritej i kritej skritej skritej och kit jednik		
Township	35 S Range 25	E Sec. 11	Ownership	Federal	refuge	land
		DESCRIPTI	ON			
Terrain	Steep mountai	ns				
Cover ty	pe Sagebrush and	grass				
Elevatio	on 4,500' + Surface a	cres 2	Water qual:	ity Exce	llent	
Existing	g access Unimpro	ved road				
		ANGLER NE	EDS			
	A	dequate for	r present.			
				•		
		FISHERY				
Ban	k angling for rai	nbow and b	rook trout,		•	
	nd de Signa Albande de Sira (Albanda) de Caralle de Albanda (Albanda) de Albanda (Albanda) de Albanda (Albanda) 				and the state of t	THE RESIDENCE OF THE PERSON OF
	Spring Summer Fa	ll Winter	Re	creation	,	our link out the beautiful and an
Heavy Medium	Rb Bt		Camping		S S F	W
Light	Rb Bt Rb	Bt	Fishing, bo	at		minu temperano
			Fishing, sh	ore	x x x	*****************
	(Ct - Cutthroat tro Golden trout, LT -		Hiking	: 4:		_
	BT - Brook trout.		Horseback r Hunting, bi	- 4		
	trout, Br - Brown		Hunting, up	.,		
	Kokanee, Ww - Warm		Nature stud	9		
	game fish)		Picnicking	- 1		
	<b>∛</b>		Sight-seein	g [		
			Swimming	ļ		
	•		Water skiin	g (		

REMARKS:

Weed problem limits the fishery.

	Priority Complete
Name Withers Lake	County Lake
Location 8 miles west of Paisley	
Township 33 S Range 17 E Sec. 27 Owner	ship USFS Lands
DESCRIPTION	
Terrain Moderately sloping mountains	
Cover type Pine forest	
Elevation 6160' Surface acres 5 Water	quality Excellent
Existing access Unimproved forest access	road for one mile.
ANGLER NEEDS	
Adequate for present	· .
	·
FISHERY	
Bank and row boat for brook trout.	
Spring Summer Fall Winter	Recreation
Heavy St Camping	S S F W
Light Bt Bt Fishing	
	, shore XXX
(Ct - Cutthroat trout, GT - Hiking Golden trout, LT - Lake trout, Horseba	ck riding
	, big game X
trout, Br - Brown trout, K - Hunting	, upland game
Kokanee, Ww - Warm water Nature	study
game fish) Picnick	
Sight⊸s Swimmin	
Water s	Contraction and Associated Contraction and Con

#### REMARKS:

No developed facilities.

Irrigation drawdown in summer on this privately developed reservoir.